Fora esca rp: Status to date and program highlights



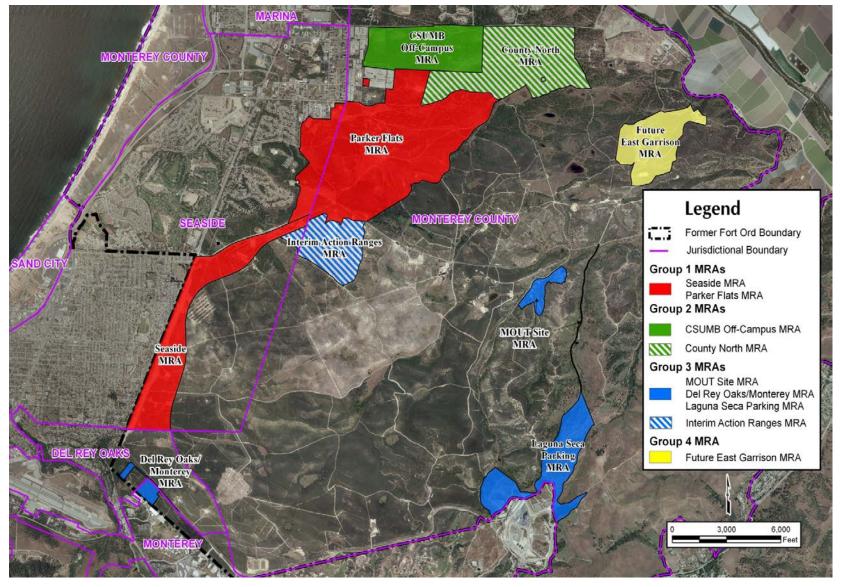
Stan Cook ESCA Program Manager FORA

F^aRA ARCADIS









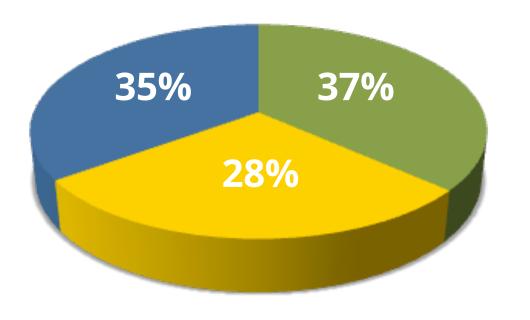
F@RA MARCADIS



History of the ESCA

- The Army and Fort Ord Reuse Authority (FORA) entered into an Environmental Services Cooperative Agreement (ESCA) in 2007.
- The ESCA grant mechanism, allows the federal government to provide cleanup funding to approved jurisdictions or Local Reuse Authorities, such as FORA.
- The purpose of the FORA ESCA Remediation Program (RP) is to address residual safety issues associated with the former munitions training operations conducted on ESCA properties at the former Fort Ord.
- The FORA ESCA RP has increased munitions cleanup capacity on the former Fort Ord, providing for simultaneous munitions remediation on the Historical Impact Area and the ESCA properties (future economic development parcels).
- FORA Responsibilities under the ESCA:
 - Abide by state and federal regulations governing a Superfund site
 - Meet the same munitions remediation standards as the Army
 - Maintain a community outreach program
 - Monthly programmatic reporting to EPA





Regulatory Site Closeout Achieved and Property Transferred

Munitions and Explosives of Concern (MEC) Field Work/Investigation and Record of Decisions (ROD) Completed

MEC Field Work Complete, Supporting Documentation In-Progress

*Pie Chart indicates percentage of acres

STATUS UPDATE: PROPERTY TRANSFER

Moving forward with land transfer

Transferred FORA ESCA properties

- County North MRA property transferred to:
 - Monterey County (2013)
- Parker Flats (Phase I) MRA property transferred to:
 - Monterey County (2013)
 - Monterey Peninsula College (2013)
 - State of California for Veterans Cemetery (2014)
 - City of Seaside (2015)

Properties with final Record of Decision (ROD) awaiting transfer

- California State University Monterey Bay Off-Campus MRA
- Del Rey Oaks/Monterey MRA
- Laguna Seca Parking MRA
- Military Operations in Urban Terrain (MOUT) Site MRA
- Interim Action Ranges MRA (ROD signed Jan 2017)

Properties in the Documentation Phase

- Group 1 Seaside and Parker Flats (Phase II) MRAs (Draft Final RI/FS: Feb 2017)
- Group 4 Future East Garrison MRA (Draft Final RI/FS: Mar 2017)



STATUS UPDATE: PROPERTY TRANSFER

ESCA RP LAND TRANSFER STATUS

MEC Field Work RI/FS Report	Proposed Plan	Record of Decision	P/OMP Site Closeou	ut Property Transfer
Munitions Response Area	Known MEC Field Work Completed	MEC Investigation & Record of Decision Completed	Final Remedy Actions Completed	Site Closeout & Property Transfer Completed
County North	\checkmark	√	\checkmark	✓
Parker Flats Phase I	\checkmark	\checkmark	\checkmark	\checkmark
DRO/Monterey	✓	\checkmark		
Laguna Seca Parking	\checkmark	\checkmark		
MOUT Site	\checkmark	\checkmark		
CSUMB Off-Campus	\checkmark	\checkmark		
Interim Action Ranges	\checkmark	\checkmark		
Parker Flats Phase II	\checkmark			
Seaside	\checkmark			
Future East Garrison	✓			







- Historical Military Use
 - Weapons and troop training
 - Firing ranges
- ESCA Phase 2 Highlights
 - 40 MEC items
 - 348 lbs. of munitions debris
 - 105,703 cu-yards soil sifted
- Cleanup Status
 - ✓ Army Phase 1 removals
 - ✓ ESCA Phase 2 Special Case Areas removal & MRA investigation
 - ✓ Residential Quality Assurance (RQA)
 - ✓ RI/FS Report in progress
 - Army Proposed Plan & public meeting
 - Army ROD
 - Remedy Implementation
 - Regulatory Certification
 - □ Land Transfer Documentation

• Proposed Future Reuses

- ✓ General Jim Moore Blvd
- Future residential
- Non-residential

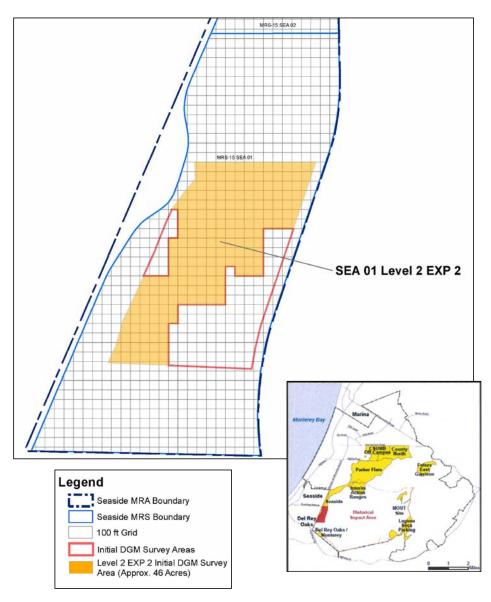
F^aRA





STATUS UPDATE : GROUP 1 MRAS

SEASIDE MRA: RQA IMPLEMENTATION PROCESS

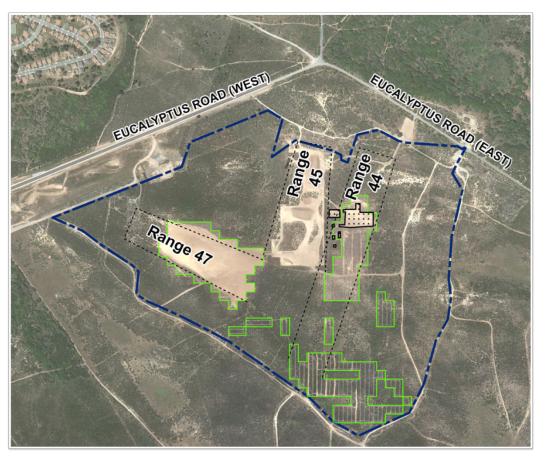


- Residential Quality Assurance (RQA) History
 - Munition investigation protocol established for designated future residential reuse
 - Must meet standards for DTSC protocol
 - Three tiered process; Levels 1, 2, 3, and 4
 - Protocol used to verify previous investigation results
- Seaside MRA RQA Implementation
 - Level 1initial evaluation performed on all residential reuse areas of Seaside MRA
 - Level 2 performed in residential reuse portions of Seaside 1, 3, & 4
 - Level 3 performed in residential reuse portions of Seaside 1 and 4
 - RQA results evaluated by DTSC
- Additional RQA Requested By DTSC
 - □ Seaside 1
 - □ Perform Level 2 in highlighted area
 - □ Analyze and document results of Level 2
 - □ Level 3 if warranted
- What's Next
 - February: vegetation cutting and removal
 - March: Field work/investigation





status update : INTERIM ACTION RANGES MRA





- Historical Military Use
 - Weapons training ranges
- ESCA Phase 2 Highlights
 - 3,645 MEC items (238 HE items)
 - 43,238 lbs munitions debris
 - Approx. 40,000 cu-yards soil sifted
- Cleanup Status
 - ✓ Army Phase 1 interim remedial action
 - ✓ ESCA Phase 2 investigation and removal
 - ✓ Focused Feasibility Study Report
 - ✓ Army Proposed Plan & public meeting
 - ✓ Army ROD
 - □ Remedy implementation
 - □ Regulatory Certification
 - □ Land Transfer Documentation
- Habitat Restoration Highlights
 - ✓ 16 native Maritime Chaparral species
 - Native species planting as specified in Habitat Management Plan



STATUS UPDATE: ESCA REMEDIATION PROGRAM

CURRENT DOCUMENT SCHEDULE: 2017*

DOCUMENT	ISSUE DATE	COMMENTS DUE
Group 1: Draft Final RI/FS Report, Seaside and Parker Flats (Phase II) MRAs	FEB 2017	MAR 2017
Group 1: Draft Final Parker Flats (Phase II) MRAs Residential Protocol Implementation Technical Report	FEB 2017	MAR 2017
Group 3: Draft Final Land Use Controls Implementation Plan / Operation and Maintenance Plan	FEB 2017	MAR 2017
Group 2: Draft Final Land Use Controls Implementation Plan / Operation and Maintenance Plan, CSUMB Off-Campus MRA	APR 2017	MAY 2017
Group 4: Draft Final RI/FS Report, Future East Garrison MRA	MAR 2017	APR 2017
Group 4: Draft Final Future East Garrison MRA Residential Protocol Implementation Technical Report Report	MAR 2017	APR 2017

* Dates subject to change



FORA ESCA REMEDIATION PROGRAM 💿

HOME ABOUT COMMUNITY SAFETY FIELDWORK DOCUMENTS + MAPS BLOG CONTACT	Т
---	---



WELCOME TO THE FORA ESCA RP WEBSITE

This site is designed to provide the public with detailed information about the Fort Ord Reuse Authority (FORA) Environmental Services Cooperative Agreement (ESCA) Remediation Program activities.



Mar 17 th	Farmers Market – Monterey Peninsula College Recurs every 3rd Friday: March - October
Apr 20 th – 23 rd	Sea Otter Classic
May 10 th	ESCA Informal Community Workshop
May 10 th	Emergency Services Coordinators
May 24 th	Users Working Group
Jul 15 th	Army Open House & Bus Tour
Nov 15 th	ESCA Informal Community Workshop*

*Date Tentative





CONTACT





- JFORA ESCA RP Twitter
- 🛆 esca@fora.org
 - 920 2nd Avenue, Suite A Marina, CA 93933
- Monthly Updates on our Hotline: 831-883-3506

OTHER RESOURCES

- Newsletters
- Technical Fact Sheets
- Access Corridor Maps
- Information Kiosks at Access
 Corridor Trailheads



ESCA RP: Environmental Services Cooperative Agreement Remediation Program

FORA: Fort Ord Reuse Authority

HE: High Explosive

LUCIP/OMP: Land Use Controls Implementation Plan/Operation and Maintenance Plan

MEC: Munitions and Explosives of Concern

MRA: Munitions Response Area

RI/FS: Remedial Investigation/Feasibility Study

ROD: Record of Decision

RQA: Residential Quality Assurance